

DESIGN OF WATER DISTRIBUTION NETWORK FOR KUSGAON VILLAGE BY USING WATER GEM SOFTWARE

Aishwarya Kshirsagar¹, Vaibhav Sawant², Mahesh Shinde³, Prathamesh Shinde⁴, Premjyot Koyade⁵, Mr. Nilesh Karmuse⁶

^{1,2,3,4,5}B. E. Students, ⁶Associate Professor, Department of Civil Engineering, Sinhgad Institue of Technology and Science, Pune, India

Abstract

Water is an essential element required for the sustenance of life. Demand for drinking is increasing on a continual basis with a corresponding increasing population. This ever-increasing demand can be fulfilled by designing efficient distribution water networks based on advanced computing including modern hydraulic systems modeling and designing software. In the present study water distribution network of the Kusgaon region of Maval is designed which is located in the district Pune. State Maharashtra, India. For the design of the Kusgaon water distribution network, study of present population, population of the three decades. dailv water demand. flow characteristics, and also a survey of the village is done with the help of digital GPS .The water distribution network for the villages is analyzed and designed with the help of Bentleys WATERGEMS software. Water distribution network systems are designed to deliver water from a source in the adequate quantity, quality, and at satisfactory pressure to all individual consumers. Water distribution networks are designed with the objective of minimizing the overall cost while meeting the water demand requirements at adequate pressures. The system is a pipeline network consisting of one source node and several demand nodes is considered to find its optimal geometrical layout which delivers known demands from source to consumers over a long period of time.

Keywords: Pipeline Network, Water GEM.

I. INTRODUCTION

There are numerous constraints that have limited the progress in improving rural water supply. These constraints may be categorized as administrative, financial, and technological. Although most countries regard financial problems as the primary constraint, it is most important to design a water distribution network economically. The water distribution system comprises components such as water sources and intake work, treatment works and storages, transmission mains, and networks. The main objective of the water supply system is to provide the system with the cheapest cost. The distribution network may have a cost depending on the area's layout. Either looped or branched configuration of pipes is provided which depends upon the general layout of the streets in the rural area capital cost of the network.

Water GEMS is a hydraulic modeling application for water distribution systems with advanced interoperability, geospatial model building, optimization, and asset management From fire flow and constituent tools. concentration analyses to energy consumption and capital cost management, Water GEMS provides an easy-to-use environment for engineers to analyze, design, and optimize water distribution systems. Α water distribution network is an essential hydraulic infrastructure that is a part of the water supply system composed of a different set of pipes, hydraulic devices, and storage reservoirs. The water distribution network connects consumers to sources of water using hydraulic Water components. distribution system infrastructure is a major component part of a water utility. A good distribution network system is essential to improve the efficiency of the water supply. Water distribution network systems are designed to deliver water from a source in the adequate quantity, quality, and at satisfactory pressure to all individual consumers.

A distribution network may have different configurations depending on the layout of the existing area. Generally, water distribution networks have a branched and looped type of configuration of pipelines. A network is said to be an optimal network in which layout is not fixed priori but it is allowed to vary in order to obtain the optimal solution. The task to be performed in this context involves the resolution of two problems which are layout and design. Water GEMS software is developed for the design and analysis of water supply networks. The software is also used for the expansion of the existing water distribution network. The software provides a required standard and economic environment for the design, analysis, and troubleshooting of new and existing supply networks with minimum time duration. The water GEMS software algorithm is based on the Gradient method. Water GEMS software gives optimal solutions irrespective of the type of network i.e., the network may be a branched network, looped network, or a combination of branched and looped networks. In other words, Water GEMS software gives solutions to any simple or complex network. The key feature of Water GEMS software is that it can be used to accurately simulate a network before it has been built or modified. Since Water GEMS is computer-based software, while simulation of network it can easily identify potential problems and nullify them within an interactive environment so that expensive errors can be avoided. Water Distribution Networks (WDNs) serve many purposes in addition to the provision of water for human consumption, which often accounts for less than 2% of the total volume supplied. Piped water is used for washing, sanitation, irrigation, and firefighting. Networks are designed to meet peak demands. The purpose of a system of pipes is to supply water at adequate pressure and flow However, pressure is lost by the action of friction at the pipe wall. The pressure loss is also dependent on the water demand, pipe length, gradient, and diameter. Several established empirical equations describe the pressure-flow

relationship these have been incorporated into network modeling software packages to facilitate their solution and use.

II. PROBLEM STATEMENT

Water is one of the most important natural resource and water scarcity is the most challenging issue at a global level. The water is most crucial for sustaining life and is required for almost all the activities of humankind, i.e., industrial use, domestic use, for irrigation; to meet the growing food and fiber needs, power generation, navigation, recreation, and also required for animal consumption.

•This project is being implemented to design the water supply system, minimize leakage, and optimize the water availability to consumers.

•It was also intended to check the capability of the water supply system components and optimize the cost of the project.

III. OBJECTIVE

Water distribution networks are designed with the objective of minimizing the overall cost of the network while meeting the water demand requirements at adequate pressures for specified maximum design discharge and also to provide the possible minimum length of the network whose operation and maintenance should be low and economical.

•To calculate the water demand of the Area.

•Convert irregular water supply to continuous water supply.

•Zoning of rural area on the basis of elevation and population density

•To study hydraulic parameters required for the design of water distribution system of the study area.

•To design the water distribution network.

IV. METHODOLOGIES

There are numerous constraints that have limited the progress in improving rural water supply. These constraints may be categorized as administrative, financial, and technological. Although most countries regard financial problems as the primary constraint, it is most important to design a water distribution network economically. The water distribution system comprises of components such as water sources and intake work, treatment works and storages, transmission mains, and networks. The main objective of the water supply system is to provide the system with the cheapest cost.

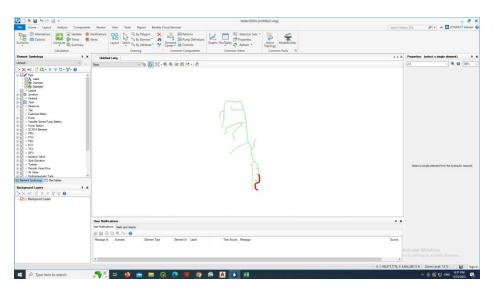
INTERNATIONAL JOURNAL OF CURRENT ENGINEERING AND SCIENTIFIC RESEARCH (IJCESR)

The distribution network may have a cost depending on the area's layout. Either looped or branched configuration of pipes is provided which depends upon the general layout of the streets in the rural area Study Area and Data Collection: The Kusgon village area is selected for the study area which is located in Maval Taluka of Pune district . The area of the village is 342.76 ha (847 acres) having a population of 1574



Fig. The study area of the village on Map

Watergem provides you with a comprehensive yet easy-to-use decision-supportive tool for water distribution network. Follow image is water GEMs window,



Steps for designing the Distribution Network -

1. Collected data of KUSGAON village AREA

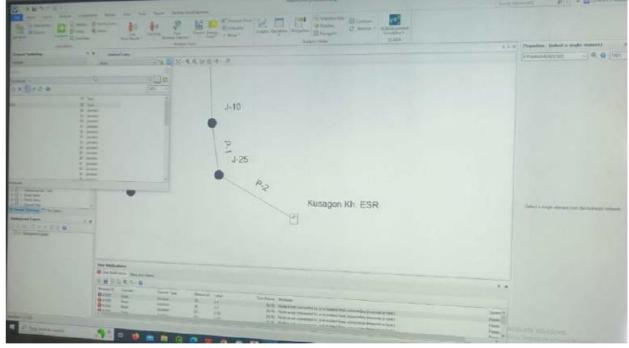
- 2. Census-based GIS and elevation Zoning
- 3. Calculate demand method.
- 4. Draw the area by using Google Earth.
- 5. Import all data in Water GEMS.

6. By using CAD design optimized water distribution network.

7. Validate and compute the network in this study.

V. RESULTS

Kusgoan village is situated in Pune district of Maharashtra state. The source for study area of ESR is located in kusgaon village. In the area pipes are laid of various materials for the distribution system. Primarily, reservoir was a focal point from where the pipes and nodes will be drawn through Water GEMS software. Elevation and flow direction were automatically taken from the input parameters by the software.



As shown in figure pipe line network of selected area ,nodes , junction,

Fig. Pipe Line Network

Length, Diameter, Elevation, etc. these are inputs, and get result as shown below,

ato X =1 min		9 X	Hitatg													41.7	Properties - Element	Symbology - Diameter
Y			law	- 28 0		9 10 9 - I	8											v 🔍 😧 100%
A	n Table Por Te	le (Current Time: 0.0001	ouro (HMwho)				-								- 0	×		
		3 8. 8 E															Property Search	
De .	1.0 . 10	I to lot u l to	tel 10 el mere													_	v cGeneralo	
	10	el Starthode	atop hode	Length (lowed)	Diameter (mm)	Fibe (Absolute)	Velacty (m/k)	Gradent	Hydraulic Grade (Stagi =	Hazen-Utilians	Flow 0./mm3	Haberial	2ore	In Active?			Label Foeld Name	Danveler Danvelar
0 LA 0 A H 871 P-1	P-1	Kunagon Kh. 25R	м	(10)	67.3	(L/min) 83.3333	0.79	(m,Am) 2.955	(m) 646.22	140.0	43.3333	100	danes				Selection Set	«Al Denerta»
Te #5 P-2	9.2	3-1	14	10	67.3	80.0000	0.37	2,733	646.15	140.0	-80.0000		100062	- P				
- B-42 P3	P-3	N	1-3	12	\$7.3	76.5657	0.36	2.531	646.12	140.0	-35.6967		<tine></tine>	9				
/ TARD P-4		3-5	2-4	7	67.3	73.3333	0.34	2.335	645.39	140.0	-73.3333	OPE	-hone>	P				
· CANCERS	P-5	3-4	34	36	67.3	66.5557	0.31	1.951	645.98	140.0	-66.6667	CPE	diane>					
· P 201 P-6	N P46	34	2-4	27	36.6	3.3333	0.02	0.017	645,98	140.0	3.3333			ø				
100-24	2.8	24	3-8	37	56.6	60.000	0.40	3.737	645.91	140.0	40.0000		<hi>hone></hi>	9				
33: 6-7	9-7	3-7	346	18	56.6	3.3333	6.82	6.317	645.91	140.0	3.3333		<fione></fione>	P				
- PR 74. F4		2.8	3 M	-6	56.6	\$3.3333	0.35	5,004	645.77	140.0	-53.3333			9				
> PE30(P-10		3-9	34	13	56.6	3.3333	0.02	6,017	845.77	140.0	3.3333		<7iprie >					
> P[30: P-10 > P[74: P-11 > P[41: P-11		3-30	3-12	44	56.6	46.5557	0.31	2.346	845.62	140.0	-46.8667		dane>					
0 TO 28: P-13		3-11 >13	3-10	176	56.6	3, 3333	0.02	0.058	645.62	140.0	43.3333		<pre>diane> </pre>					
- CO - 14	3 P-13	143	24		56.6	36,6667	0.24	1.901	645.45	140.0	-36.6667		-figners	5				
- In #1: P-15		3-14	14	74	56.6	1.3333	0.02	0.018	\$45,45	140.0	3.3333		dianes					
- 54 P H	8 P-28	5-15	2-14	127	56.6	3.3333	0.02	0.015	645.38	140.0	-3.3333		(fight)					
P 721 F-13	2 9.12	5-15	247	123	56.4	30.0000	0.20	1.025	645.38	140.0	-30.0000		<td>9</td> <td></td> <td></td> <td></td> <td></td>	9				
- A 71: P-18	8 9-18	3-17	141	78	26.6	18.5557	0.11	0.348	645.25	140.0	-35.666.7		-chanes	9				
- H 41(P-1)		3-18	3-17	20	56.6	20.0000	0.07	0.135	645.25	140.0	20.0000		<none></none>					
mart 5 51: P-21	8 P-30	3-29	1-14	122	56.6	3.3333	0.02	0.018	645.25	140.0	3.3333	CPE	chionec>	9				
12 1-22	1 9-21	3-20	3-18	138	56.6	3.3333	0.02	0.018	645.25	140.0	3.3333	OPE	-mme>	9				
000 77: P-23		3-21	1-23	205	36.6	10.0000	0.07	0.135	645.23	140.0	- 23.0000	CPE						
人 = 40(+2)		3-22	1-11	58	56.6	3.3333	0.02	0.918	645.23	140.0	3.3333	OPE	<toore></toore>	P .				
Ba 76: P-25	5 P-25	3-23	3-25	98	56.6	3.3333	0.02	0.017	645.22	140.0	-3.3333		«hione»	9				
48.6.34	4 9-34	3-34	3-23	53	56.6	3.3333	6.92	0.018	645.32	140.0	3.3333	-CPE	<pane></pane>					

Fig. Input Table

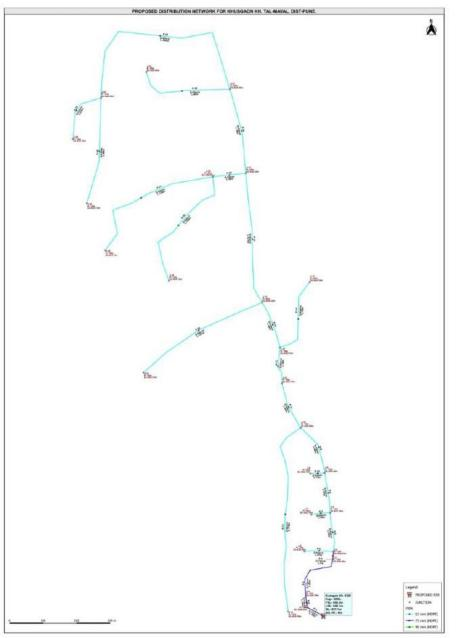


Fig. Output of Water GEM

In the given network the ductile iron pipes are used and the different colors of pipe show different diameters and for distribution of pipe the radial method is used. In the given network different diameter of pipes are shown in different colors and the details are as shown in tables.

Sr. No.	Diameter	Colors
1	63 mm	Blue
2	75 mm	Violet
3	90 mm	Green
4	110 mm	Red

I. Color Coding of Pipe with Diameter

VI. CONCLUSIONS

In this project Water GEMS software is used for obtaining optimal design of water supply network of a part of kusgaon village. The software also gives different alternative optimal design solution considering pipe diameters and pipe material. The WaterGEMS software provide required standard and economic environment for design, analysis and troubleshooting of new and existing supply network with accuracy and minimum time duration. The software is also used for solving problems in existing network and also in expansion of existing water supply network. With the help of Water GEMS software an optimal water distribution network is designed and also helps in achieving objective of minimizing the overall cost while meeting the water demand requirements at adequate pressures for specified maximum design discharge over a long period of time. In this project Water GEMS software is used for obtaining optimal design of water distribution network of a part of kusgaon village. The software provides required standard and economic environment for design, analysis and troubleshooting of new supply network with minimum time duration.

REFERENCES

[1] Rushikesh Babasaheb Dhende, Rutwik Ravindra Borhade, and Tushar Pramod Patil, "water supply projects evaluation with watergems software", IJARIIE-INSS, volume 2 no 1. 2016.

[2] Vidhi N. Mehta, and Geeta S. Joshi, "Design and Analysis of a Rural Water Supply System Using Loop 4.0 and Water Gems V8i for Nava Shihora Zone 1.",IJEAT volume no 9, issue no 1, oct 2019

[3] Pravin Kumar Shinde, Prashant Patil, and Rahul Hodage, "Design and Analysis of a Water Distribution Network Using Water GEMS.", IJARSE volume no 7, issue no 3, April 2018

[4] Ms. Mohini M. Dumane, and Punam S. Salunke, "WATER DISTRIBUTION NETWORK BY USING WATERGEMS SOFTWARE",IJCRT volume 6 issue 2 April 2018

[5] Tejaswini. R, Monica. M, Ashwini B. "Design of a water supply distribution network using Epanet software – a case study of v Espinet Nagar, Mandya.". IRJET volume no 7 ,issue no 8, aug 2020.